




How to reach us

Below you will find some indications on how to reach Trento.



By train

There are two main lines that reach Trento: the *Brennero line* (from Rome to Innsbruck) and the *Valsugana line* (from Venice to Trento). From Venice it may be faster to take a train to Verona and then from Verona to Trento. For information on train connections, go to the following website: <u>Ferrovie dello Stato.</u>





By plane

You can choose among the following options:

Verona Catullo Airport - 90 km: this airport is the best option to reach Trento, but it has direct flight connections only with the main European airports. The airport has a <u>shuttle bus service</u> with quick and frequent connections to the railway station of Verona. From there it takes about one hour to reach Trento by train. It is also possible to take a taxi directly from the airport to Trento, but it will be quite expensive (about 160 euros). If you are travelling by car from Verona airport, take the motorway A22 direction Brennero from the entrance *Verona nord*.

<u>Venezia Marco Polo</u> - 125 km: the airport is connected to the nearby railway stations of Venice-Santa Lucia and Mestre-Venice by <u>scheduled bus services</u>. It takes about two hours and half to reach Trento from Venice (most of the times you have to change in Verona). By car take the SS14 and then continue on A27, take the exit direction *Milano/Bologna* and continue on motorway A4 Milano-Venezia direction Milano. After 70 km take the exit *Brennero/Verona* direction Brennero and take the A22.


<u>Milano Linate</u> - 245 km: the <u>shuttle service</u> will take you to the Stazione Centrale of Milano in about 20 minutes and from this railway station you can take a train to Trento. There are few direct trains and most often it is necessary to change in Verona Porta Nuova. Trains to Verona are frequent and reach it in about one hour and half. From Verona there is a train to Trento almost every hour.

By car follow direction to motorway A4 *Milano/Venezia* direction Venezia After 100 km take the *Peschiera* exit and follow direction to A22 motorway. Take the A22 direction Brennero.

<u>Milano Malpensa</u> – 300 km: this is the largest intercontinental airport in Northern Italy. Also from Malpensa there is a shuttle service to Milano Centrale, but it takes about 50 min to reach it.

By car take the strada statale SS336 direction A8 *Milano*. Then take the motorway A8 and after 12 km take A4 motorway direction *Venezia*. After 100 km take the *Peschiera* exit and follow direction to A22 motorway (direction Brennero).

Bergamo-Orio al Serio 185 km: this is a low cost airport close to Milano. Also from Bergamo there is a shuttle service to Milano Centrale station (it takes about 50 minutes).





<u>Roma – Fiumicino Airport</u>: despite Rome is quite remote from Trento, it could be an option, particularly if you are travelling on intercontinental flights. From Fiumicino there is a <u>train shuttle</u> to Roma Termini station (30 min). From this station there are two daily high-speed trains reaching Trento in four hours and several other options that take about five hours and half.

<u>Bolzano</u> - 60 km: this is a small airport and there is no bus shuttle service, but it is possible to reach the <u>public bus stop</u> on foot, then the bus will take you to the railway station in town. There is a direct train to Trento almost every half an hour and it takes from 30 to 50 min to reach Trento.

If you are travelling by car, just take the motorway A22 direction Modena (entrance *Bolzano sud*). After 45 km take the exit *Trento nord* and follow the SS12 direction *centro*.

By car or coach


You can reach Trento by the following roads:

- Strada Statale dell'Abetone e del Brennero **SS12**;
- Autostrada del Brennero from Modena to Brennero A22 motorway, phone (+39) 0461 980085; if you travel on the A22, it is necessary to take the Trento Sud exit (<u>Trento centro is closed</u>) and follow the SS12 direction Trento centro;
- Superstrada della Valsugana for those coming from Venice SS47;
- Strada Statale 45 bis (Gardesana Occidentale) for those coming from Brescia.

City travel

The city has an efficient urban travel system (yellow and purple buses) run by <u>Trentino Trasporti spa</u>. Extra urban buses are run by the same company. If you visit the Trentino Trasporti office at the main railway station, you can pick up a timetable "Guida ai trasporti del Trentino".

Taxis can be caught anywhere in the city or booked on the phone number (+39) 0461 930002.





Further Information

The Trentino Region has a lot of interesting monuments situated in Trento and in its surroundings: museums, castles and several other attractions. For further information visit <u>http://www.visittrentino.it/</u>

To find out more about the city of Trento visit <u>www.comune.tn.it</u> or <u>www.apt.trento.it</u>